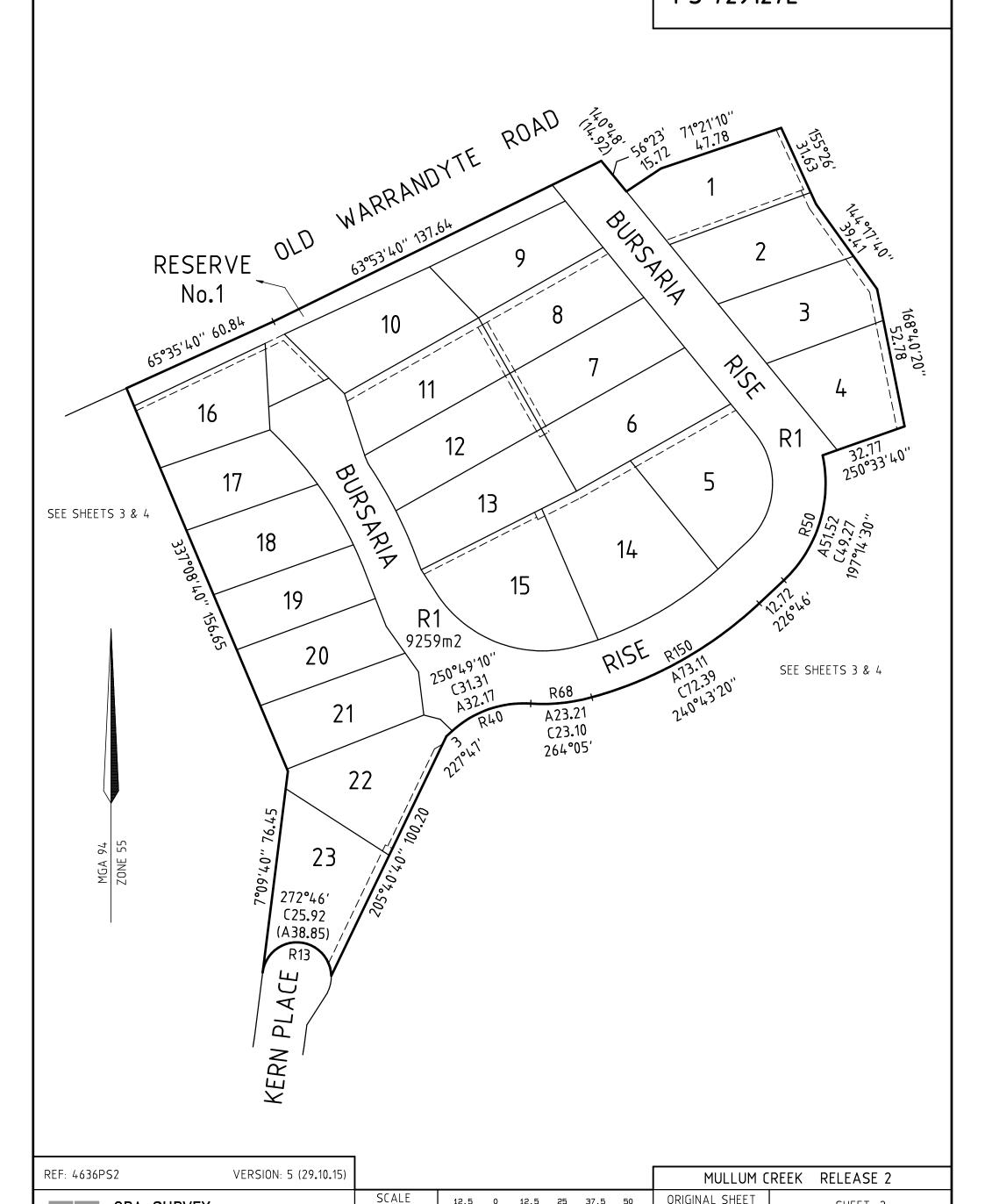
## PS 729127L PLAN OF SUBDIVISION **EDITION 1** LOCATION OF LAND Council Name: Manningham City Council Council Reference Number: SC15/007113 Planning Permit Reference: PL09/020741 PARISH: NUNAWADING SPEAR Reference Number: S076782H CROWN ALLOTMENT: 145 (PART) Certification PS 724255D LOTS A, B, C, D & E LAST PLAN REF: This plan is certified under section 6 of the Subdivision Act 1988 LP 209954P LOTS 1, 2 & 3 Public Open Space TITLE REFERENCE: VOL ; VOL FOL FOL A requirement for public open space under section 18 of the Subdivision Act 1988 VOL FOL ; VOL FOL Has not been made at Certification ; VOL 9935 FOL 983 VOL FOL VOL 9935 FOL 984; VOL 9935 FOL 985 Digitally signed by: Simone Boyd for Manningham City Council on 17/02/2016 POSTAL ADDRESS: OLD WARRANDYTE ROAD DONVALE 3111 MGA CO-ORDINATES: E 340 470 OF APPROX. CENTRE N 5 817 320 OF LAND IN PLAN ZONE 55 VESTING OF ROADS OR RESERVES NOTATIONS **IDENTIFIER** COUNCIL/BODY/PERSON MANNINGHAM CITY COUNCIL R1 (ROAD) RESERVE No.1 MANNINGHAM CITY COUNCIL NOTATIONS **DEPTH LIMITATION:** DOES NOT APPLY SURVEY: THIS PLAN IS BASED ON SURVEY IN BP2984F STAGING: THIS IS NOT A STAGED SUBDIVISION PLANNING PERMIT NO: PL09/020741 THIS SURVEY HAS BEEN CONNECTED TO PERMANENT MARKS: BULLEEN PM 237 & PM 103; NUNAWADING PM 841 IN PROCLAIMED SURVEY AREA NUMBER: MULLUM CREEK RELEASE 2 No of Lots: 23 Release 2 Land Area: 4.697ha EASEMENT INFORMATION LEGEND: E - ENCUMBERING EASEMENT R - ENCUMBERING EASEMENT (ROAD) A - APPURTENANT EASEMENT EASEMENT WIDTH **PURPOSE** ORIGIN LAND BENEFITED/IN FAVOUR OF REFERENCE (METRES) E-1 SEWERAGE 2 THIS PLAN YARRA VALLEY WATER 3 E-2 SEWERAGE THIS PLAN YARRA VALLEY WATER DRAINAGE 3 THIS PLAN MANNINGHAM CITY COUNCIL E-3 2 THIS PLAN DRAINAGE MANNINGHAM CITY COUNCIL ORIGINAL SHEET REF: 4636PS2 VERSION: 5 (29.10.15) SHEET 1 OF 4 CRA SURVEY PTY LTD SIZE: A3 LAND SURVEYORS TOWN PLANNERS Digitally signed by: Paavo Jukka Tynkkynen (CRA Survey DEVELOPMENT CONSULTANTS Surveyor's Plan Version (5 (29.10.15)), 7A/346 Belmore Road office@crsurvey.com.au 02/02/2016 Balwyn Vic 3103 Tel: 03 9890 0933

## PS 729127L



CRA SURVEY PTY LTD

LAND SURVEYORS TOWN PLANNERS **DEVELOPMENT CONSULTANTS** 

7A/346 Belmore Road office@crsurvey.com.au Balwyn Vic 3103 Tel: 03 9890 0933 Balwyn Vic 3103

1:1250

02/02/2016

Digitally signed by: Paavo Jukka Tynkkynen (CRA Survey Pty Ltd),

Surveyor's Plan Version (5 (29.10.15)),

12.5

LENGTHS ARE IN METRES

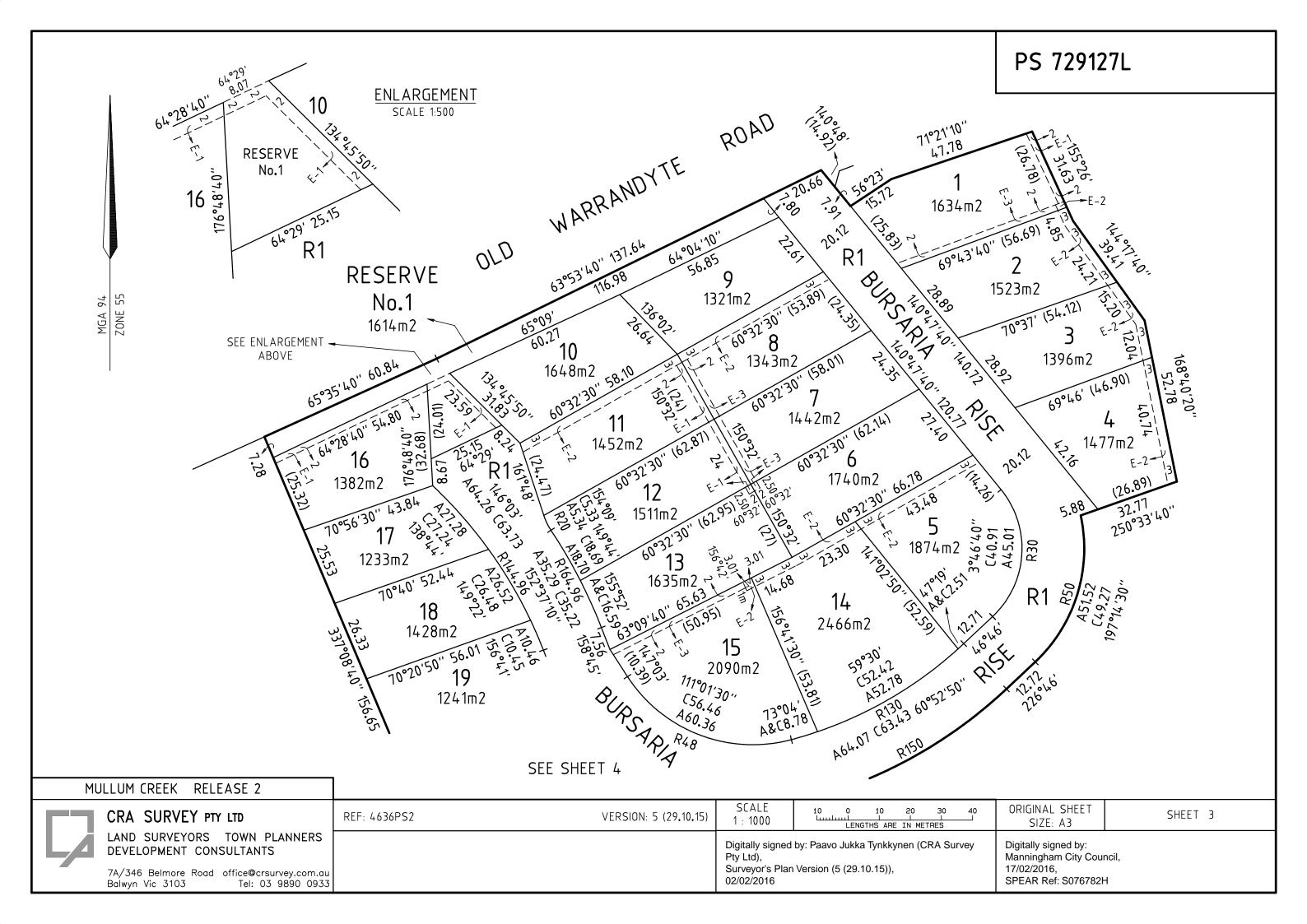
17/02/2016,

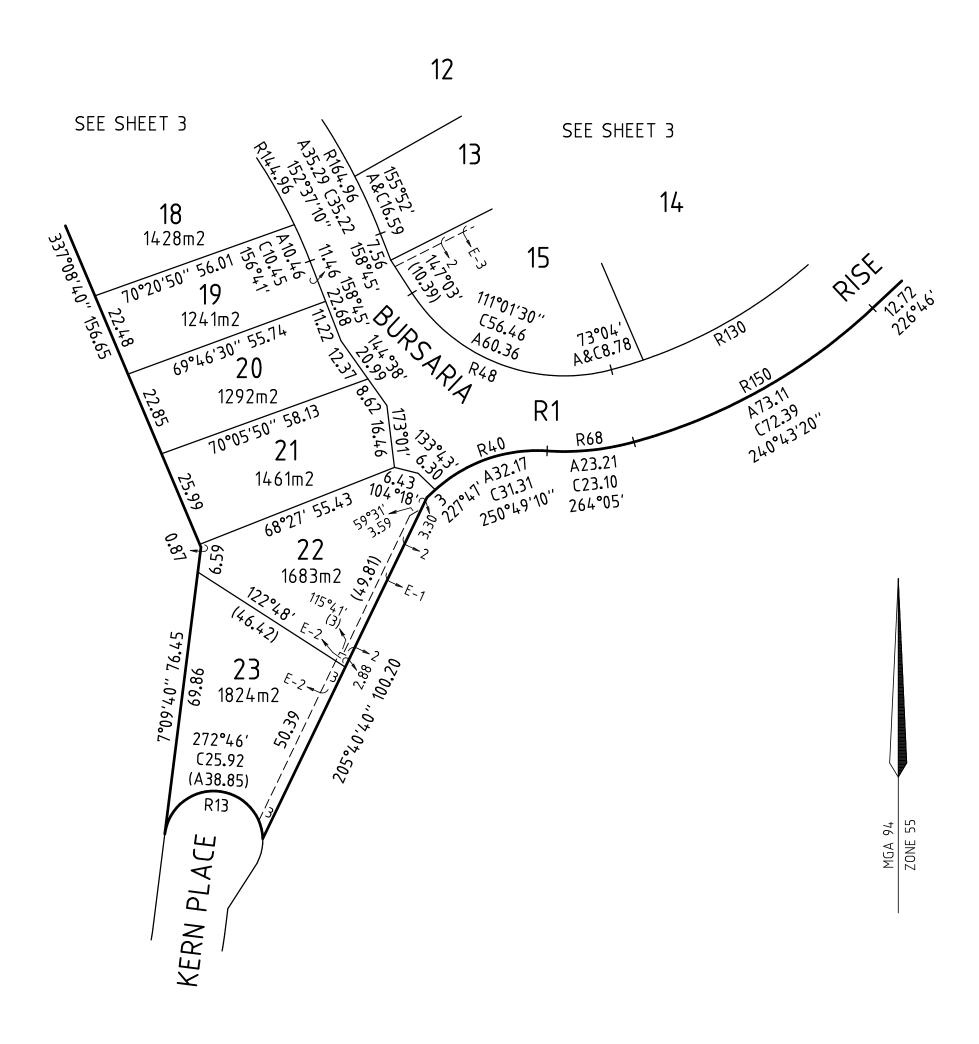
SIZE: A3 Digitally signed by: Manningham City Council,

SHEET 2

ORIGINAL SHEET

SPEAR Ref: S076782H





REF: 4636PS2

VERSION: 5 (29.10.15)

CRA SURVEY PTY LTD

LAND SURVEYORS TOWN PLANNERS

DEVELOPMENT CONSULTANTS

7A/346 Belmore Road office@crsurvey.com.au Balwyn Vic 3103 Tel: 03 9890 0933

SCALE 1 : 1000	10 	0	10 	20 	30 	40
	LENGTHS ARE IN METRES					

Digitally signed by: Paavo Jukka Tynkkynen (CRA Survey Pty Ltd), Surveyor's Plan Version (5 (29.10.15)),

02/02/2016

MULLUM CREEK RELEASE 2

ORIGINAL SHEET SHEET 4

SIZE: A3

Digitally signed by: Manningham City Council, 17/02/2016, SPEAR Ref: S076782H